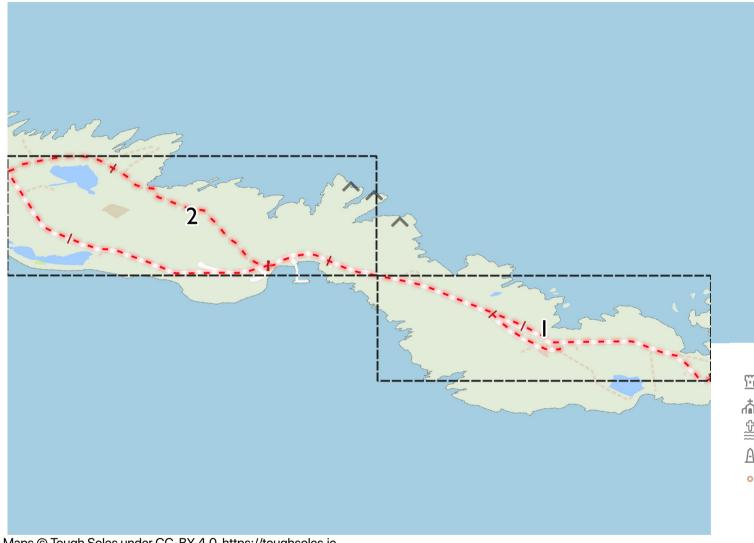


Sli Dhun na NGall - Sli Thoari - Tory Island Loop



Castle

Church

Holy Well

Standing Stone or Cairn

Ringfort or Barrow

Peak

Viewpoint

Parking

Windmill

Pylon

Maps © Tough Soles under CC-BY 4.0. https://toughsoles.ie

Please don't use these maps to put yourself into any danger. Information portrayed on these maps does not give you a right of way. Always follow instructions by landowners and always leave no trace.

Find these maps useful? Consider supporting their development on https://patreon.com/toughsoles.

Trails data from Sport Ireland. National Monuments © DCHLG. Map data © OpenStreetMaps Contributors. Height data © NASA SRTM. Townland names @ Ordnance Survey Ireland.

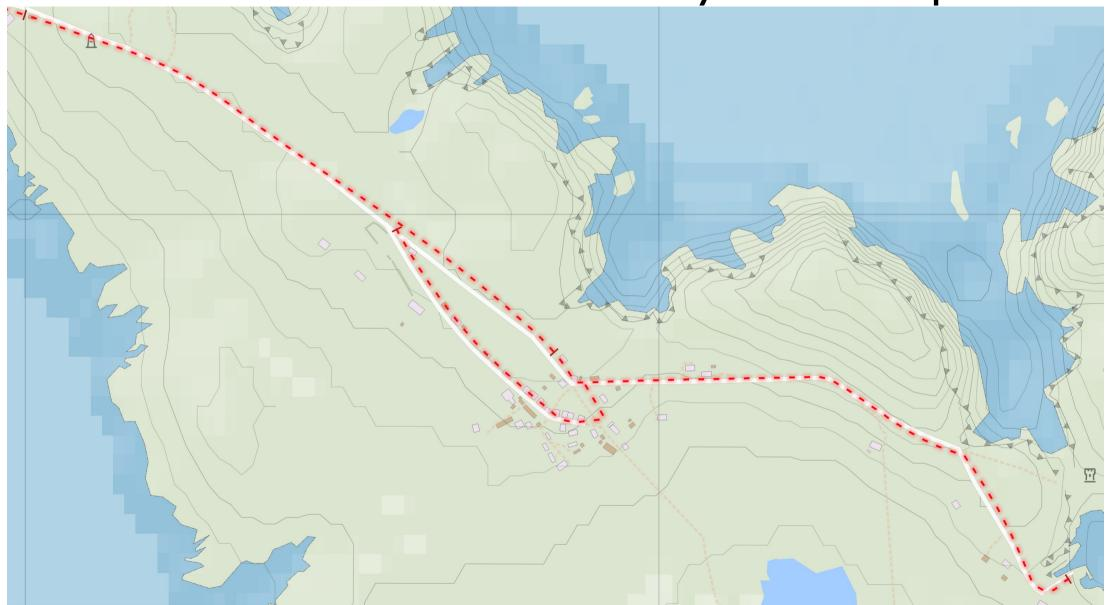
Map by Tough Soles. All data licensed under CC-BY 4.0.







Sli Dhun na NGall - Sli Thoari - Tory Island Loop I



Maps © Tough Soles under CC-BY 4.0. https://toughsoles.ie

Please don't use these maps to put yourself into any danger. Information portrayed on these maps does not give you a right of way. Always follow instructions by landowners and always leave no trace.

Find these maps useful? Consider supporting their development on https://patreon.com/toughsoles.

Trails data from Sport Ireland. National Monuments © DCHLG. Map data © OpenStreetMaps Contributors. Height data © NASA SRTM. Townland names © Ordnance Survey Ireland.

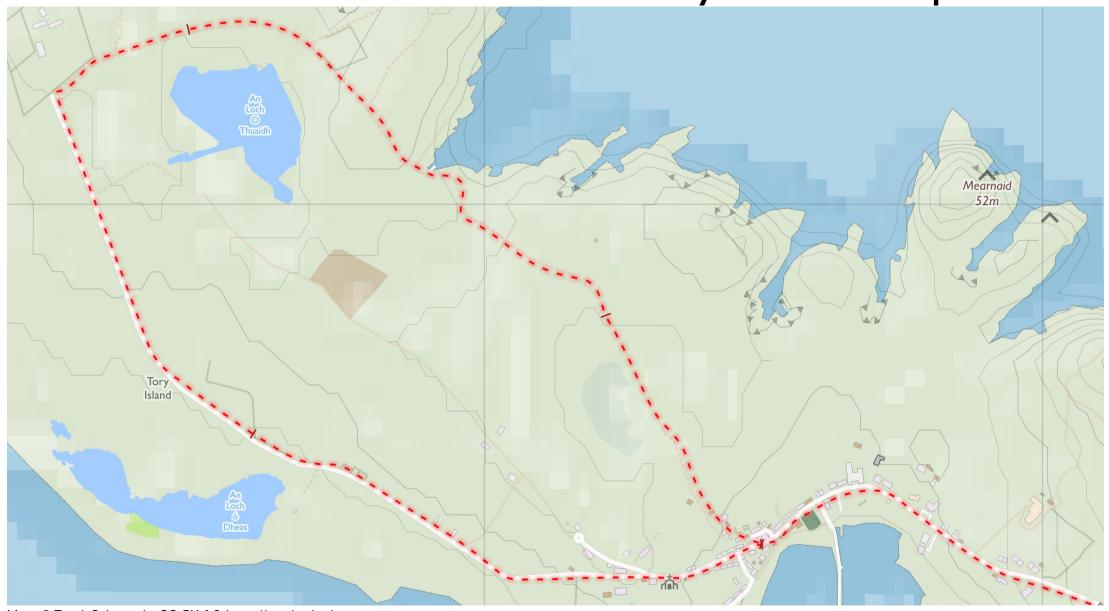
Map by Tough Soles. All data licensed under CC-BY 4.0.



Map Last Updated: 2019-07-22

St.

Sli Dhun na NGall - Sli Thoari - Tory Island Loop 2



Maps © Tough Soles under CC-BY 4.0. https://toughsoles.ie

Please don't use these maps to put yourself into any danger. Information portrayed on these maps does not give you a right of way. Always follow instructions by landowners and always leave no trace.

Find these maps useful? Consider supporting their development on https://patreon.com/toughsoles.

Trails data from Sport Ireland. National Monuments © DCHLG. Map data © OpenStreetMaps Contributors. Height data © NASA SRTM. Townland names © Ordnance Survey Ireland.

Map by Tough Soles. All data licensed under CC-BY 4.0.



Map Last Updated: 2019-07-22